

Search

Search



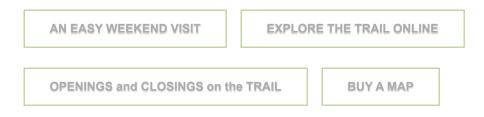
Friends of the Old Croton Aqueduct

PLAN A VISIT Join or Renew!	WALKS & TOURS & EVENTS Store	BLOG	HISTORY	WHAT WE DO	GET INVOLVED	
--------------------------------	---------------------------------	------	---------	------------	--------------	--

# **PLAN A VISIT**

The Old Croton Aqueduct trail is perfect for jogging, hiking, dirt biking and walking with strollers, although some sections of the trail have small stones and occasional tree roots. The trail can be muddy after a heavy rain but, on the whole, drainage is good.


If you are on the trail, you may use the Travelstorys app which is a GPS-based audio guide for walkers and bikers in the area. Only part of the app covers the trail, but it will enhance your experience.



Privacy - Terms




# THE KEEPER'S HOUSE



**GUIDED WALKS & TOURS** 



# **SELF-GUIDED WALKS**



# **MAPS and ACCESS**



## **ATTRACTIONS ON THE TRAIL**



FAQ

## AN EASY WEEKEND VISIT

If you're looking for an easy day trip from New York City or elsewhere in Westchester, we recommend first-time visitors take Metro North Hudson Line to Dobbs Ferry (download weekend schedule). There are many restaurants nearby for brunch (Please check to see their status during Covid-19 isolation period). You can walk up the (steep) hill on Walnut Street to the Keeper's House Visitor Center which is open Saturdays and Sundays from 1pm-4pm. We have maps there, as well as an exhibition about The Aqueduct, helpful docents, bathroom, water and an interactive kiosk to plan further walks.

https://aqueduct.org/plan-visit

#### 8/2/23, 11:25 AM

#### Plan a Visit | Friends of the Old Croton Aqueduct

There are two options from The Keeper's House: You can hike north about 3.5 miles to the Lyndhurst Estate and the Riverwalk. On the way you can take a look at The Octagon House (they give tours on weekends, but you must register in advance). To return from Lyndhurst you would have to walk about 30 mins back down to Irvington, which is a scenic town with lots of resturants. Alternatively, you can walk about 3.5 miles south on the trail from The Keeper's House to Untermyer Gardens. Untermyer is a beautiful place for picnics, and is directly uphill from the Greystone MTA station for your return trip.

If you are not starting at the Keeper's House, we strongly recommend that visitors order our Map/Guide before arrival, as without it you may have difficulty navigating some of the trail's detours. Less-detailed FREE MAPS you can download and print are also available.

## **PLAN A VISIT**

Openings and Closings Along the Trail	
Maps & Access	
Interactive Map	
Retail Outlets for Our Maps	
Self-Guided Walks	
Attractions on the Trail	
FAQ	
26- and 41-Mile Walker Recognition	

**BUY NOW** 

8/2/23, 11:25 AM



Plan a Visit | Friends of the Old Croton Aqueduct

## **MAP - WESTCHESTER SECTION**

\$5.00

In stock

Add to cart

### **ABOUT US**



Friends of the Old Croton Aqueduct is a private, non profit volunteer organization formed to protect and preserve the Old Croton Aqueduct. The Friends work to raise public awareness of the Aqueduct and trail and to secure the resources that will enable this historic greenway to remain unspoiled in perpetuity.

### MEET THE BOARD

Friends of the Old Croton Aqueduct 15 Walnut Street

#### https://aqueduct.org/plan-visit

#### 8/2/23, 11:25 AM

Dobbs Ferry, NY 10522 (914) 693-0529

### **PRIVACY POLICY**

## **MAP AND GUIDES**



\$5.00

Map - Westchester Section Map - New York City Section \$5.00

In stock

Add to cart



\$5.UU		

Add	to	cart

## **CONTACT US**

Please submit information about downed or precarious trees, trail washouts, illicit use of the trail and other trail matters to OCATrailTips@parks.ny.gov. Describe your concerns in some detail, and provide a description of the location, including municipality and cross streets, to assist in finding the area. Steven Oakes, manager of Old Croton Aqueduct State Historic Park, and his State Park staff will tend to the matter as soon as they can.

### **Contact the Friends**

DONATE

## **BECOME A MEMBER**

You'll receive one map of your choice, plus invitations to walks and tours.

### View our IRS forms

## SIGN UP FOR OUR EBLASTS

## EBlast Signup

### Email\*

Enter Email here

#### **First Name**

Your first name here

## Last Name

Your last name here

Submit

Plan a Visit | Friends of the Old Croton Aqueduct











Copyright © 2009-2023 Friends of the Old Croton Aqueduct. All rights reserved. LOGIN